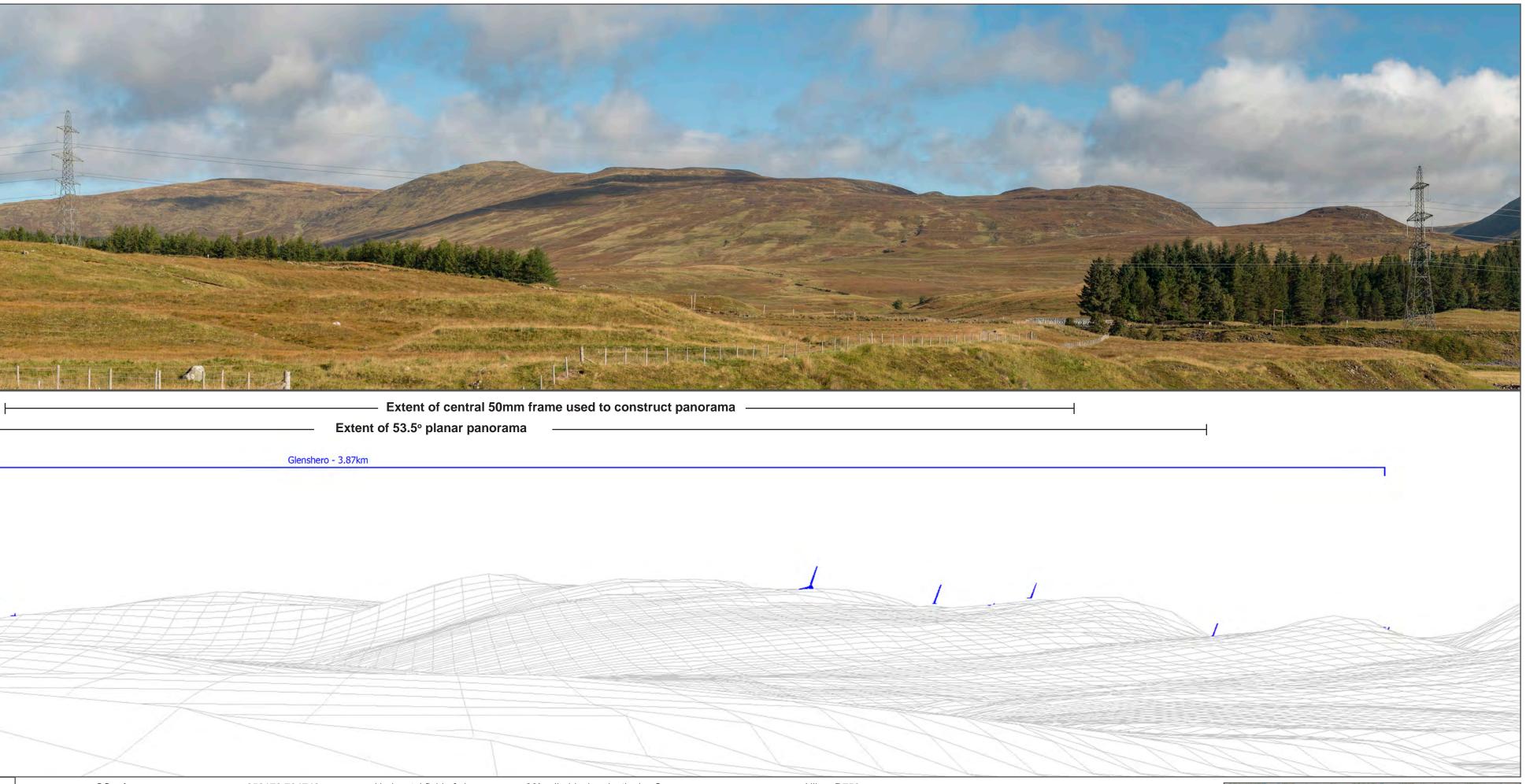
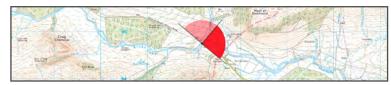
and the second se	a series and a series when the series	and a second she a
		and the second second second
and the second		
	and the second	A CARLER AND A CARLE
	and the second sec	
A second s	and the second s	and a second
and the second	and the second	
to write the local sector of the sector of	and the second	and the state of the second second second
Describe Distances		
Baseline Photograph	and the second	
	<b> </b>	
	1 1 1	1
	1 1	14
Wireline Drawing		
Figure: 4.17a		
Viewpoint 10: Corrieyairack Pass (Garva Bridge)		RAMBOLL
Glenshero Wind Farm Environmental Impact Assessment Report		NATE OFF
Opensities with rather through the interval interval as a set of the interval i		



OS reference:252178 794742Eye Level:295m AODDirection of view:355°Distance to Development:3871m Horizontal field of view: Principal distance: Nikon D750 50mm (Nikon AF 50mm f/1.4) 1.5m AGL 90° cylindrical projection) Camera: 812.5mm Lens: Camera height: Date and time: 19/09/2017 10:00







OS reference: Eye Level: Direction of view: Distance to Development:

252178 794742 295m AOD 85° 3871m

Horizontal field of view: Principal distance:

90° cylindrical projection) Camera: 812.5mm Lens:

Camera height: Date and time:

Nikon D750 50mm (Nikon AF 50mm f/1.4) 1.5m AGL 19/09/2017 10:00


## RAMBOLL

**Figure: 4.17b** Viewpoint 10: Corrieyairack Pass (Garva Bridge)

Glenshero Wind Farm Environmental Impact Assessment Report

9	10	11	13	12 14	
				4	
Wireline Figure: 4.17c					
Viewpoint 10: Corrie	yairack Pass (Garva B	Bridge)			RAMBOLL

Glenshero Wind Farm Environmental Impact Assessment Report



OS reference: Eye Level: Direction of view: Distance to Development: 3871m

252178 794742 295m AOD 355°

Horizontal field of view: Principal distance: Paper size: Correct printed image size: 820 x 260 mm

53.5° (planar projection)Camera:812.5mmLens:841 x 297 mmCamera he

Camera height: Date and time:

Nikon D750 50mm (Nikon AF 50mm f/1.4) 1.5m AGL 19/09/2017 10:00



OS reference: Eye Level: Direction of view: Distance to Development:

252178 794742 295m AOD 0.89° 3871m

Horizontal field of view: Principal distance: Paper size: Correct printed image size:

53.5° (planar projection) 812.5mm 841 x 297 mm 820 x 260 mm

Camera: Lens: Camera height: Date and time:

Nikon D750 50mm (Nikon AF 50mm f/1.4) 1.5m AGL 19/09/2017 10:00



Figure: 4.17d Viewpoint 10: Corrieyairack Pass (Garva Bridge)

Glenshero Wind Farm Environmental Impact Assessment Report